





S-101 Road Map

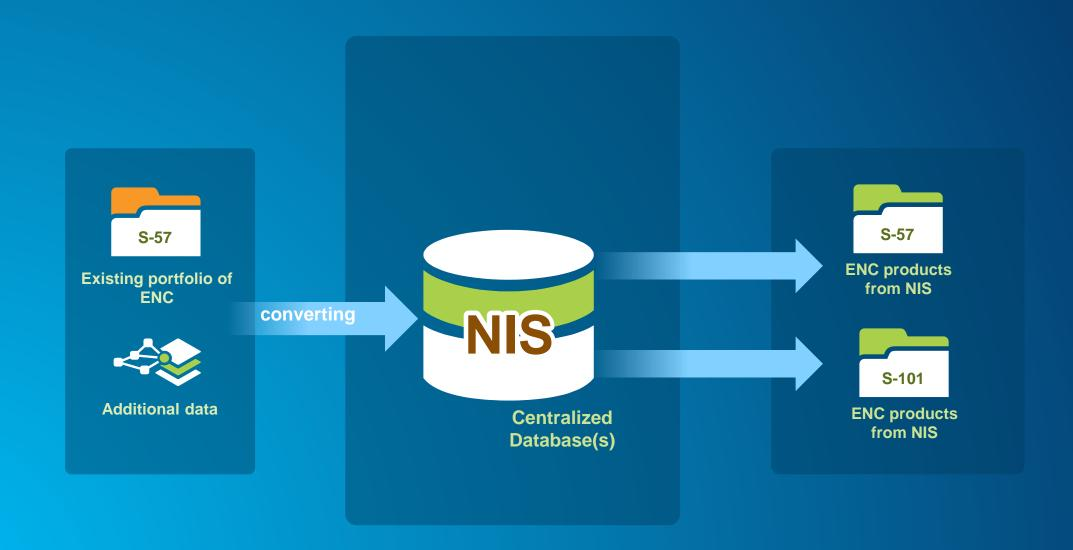
Advancing Next Generation Standards



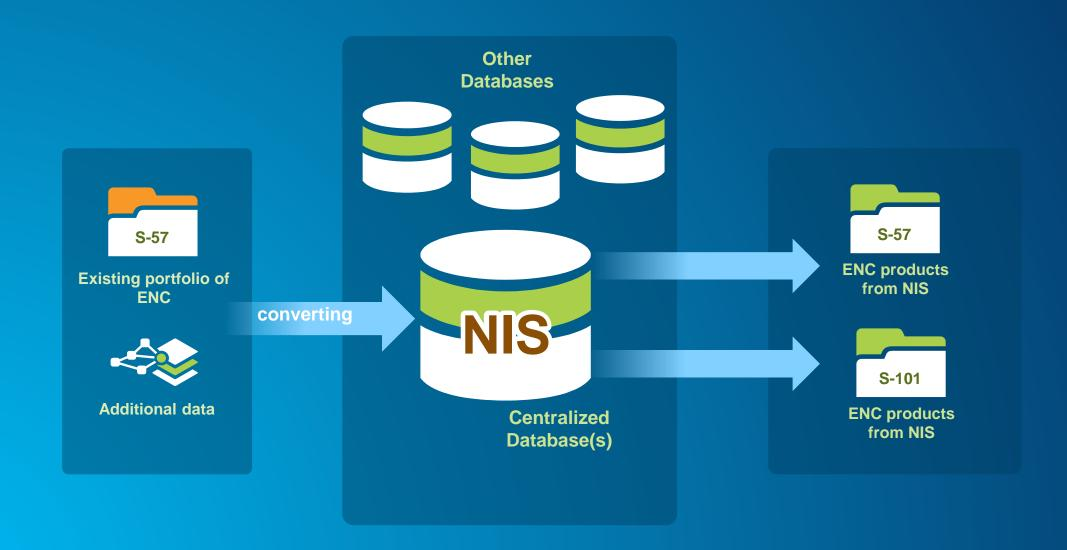
Contemplating Migration from S-57 to S-101

- Gradual transition of the SOLAS users
- Extended period of time with S-57/S-101 overlap
- HOs to learn how to encode the new spec.
- Manage, Analyze, Produce and Maintain two types of ENC products
- Cartographic departments:
 - Flexible migration
 - Gradually leveraging S-101 content

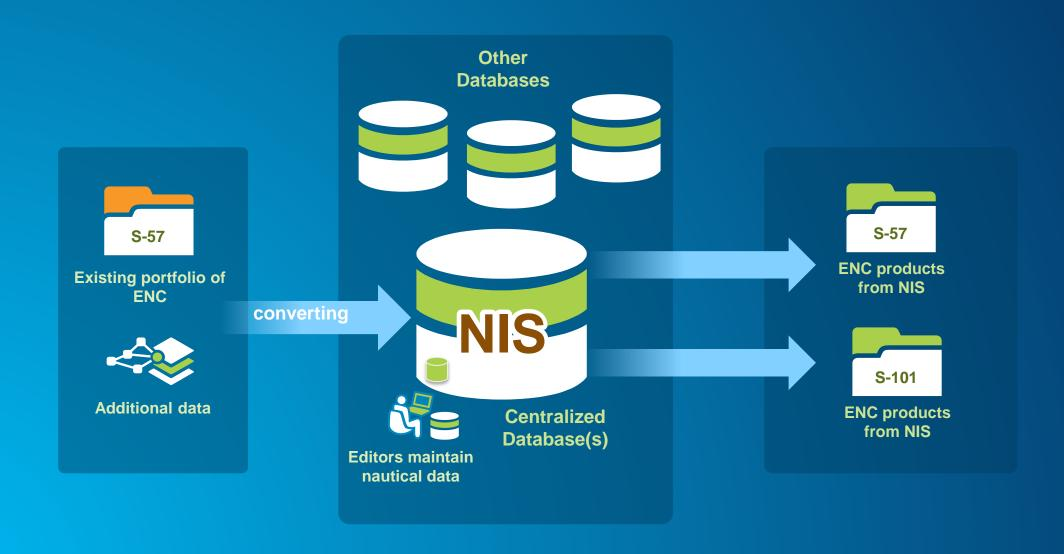
Dual ENC Production



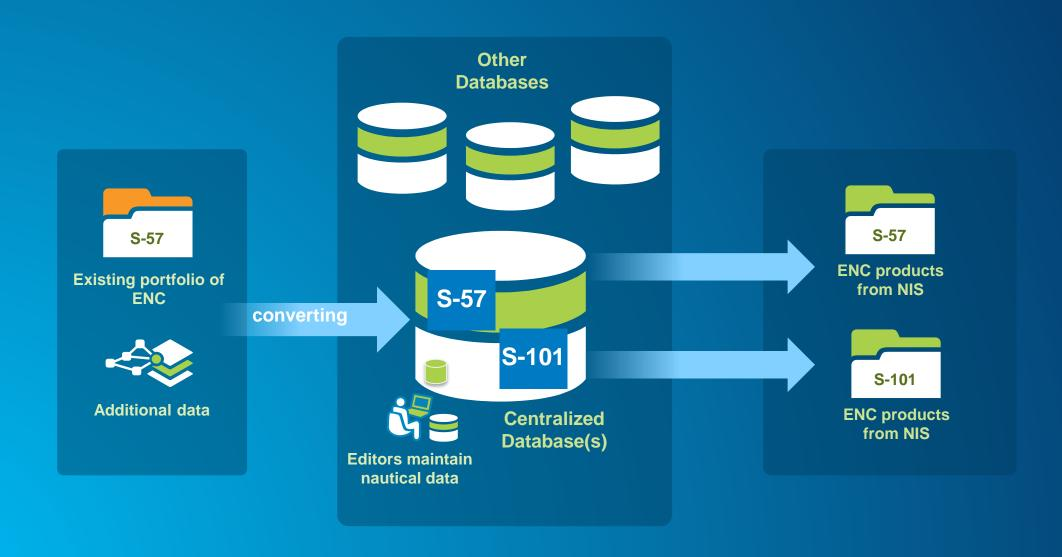
One or more Databases



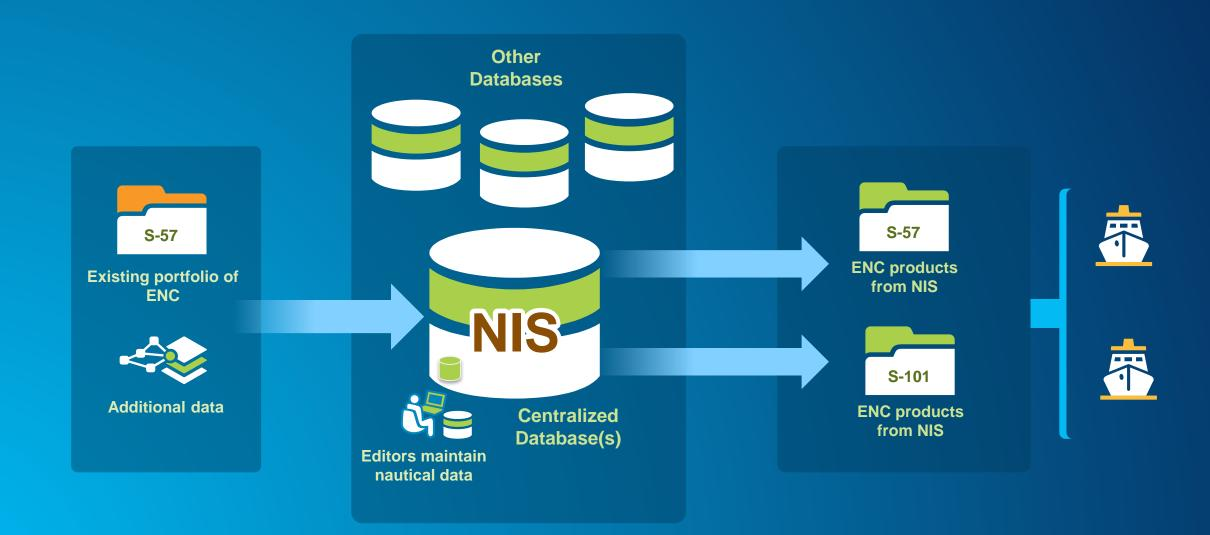
Capturing S-101 features



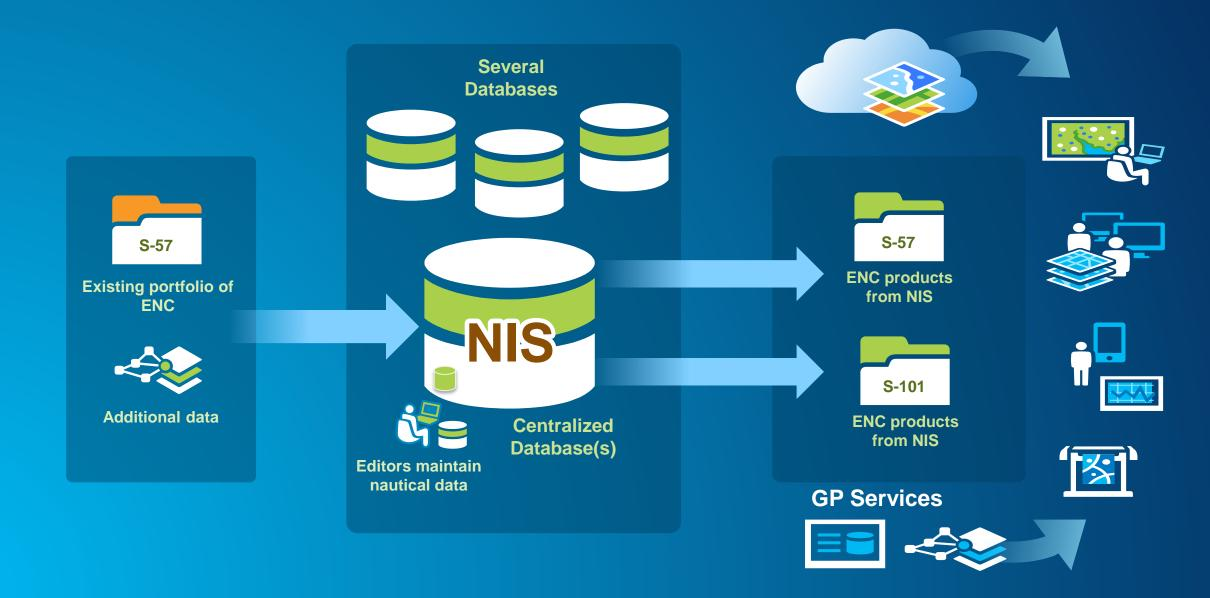
Managing new elements and additional features



Serving the SOLAS and non-SOLAS market

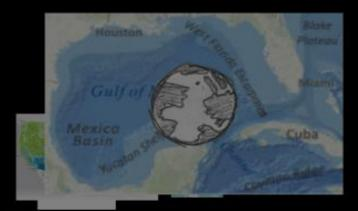


And an opportunity to serve a large non-navigational market





NRC (2011) Critical Infrastructure for Ocean Research and Societal Needs in 2030























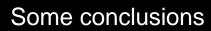














Understanding our world.

Thank you!

rponce@esri.com